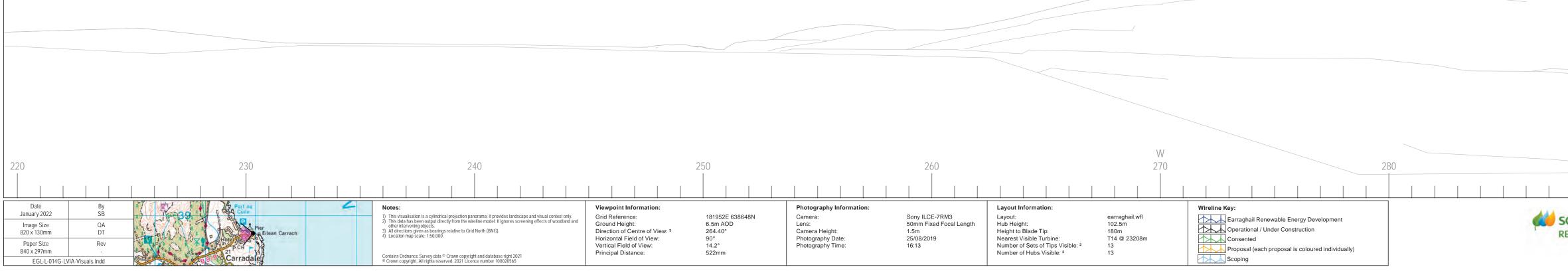

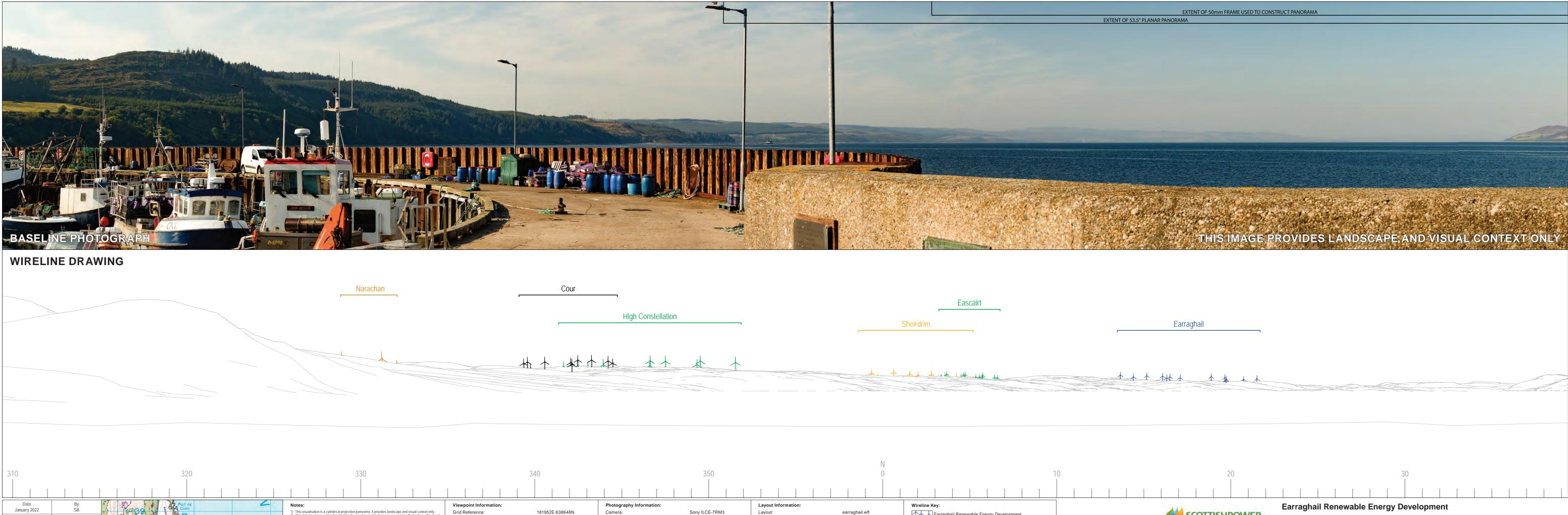


# WIRELINE DRAWING









**BASELINE VISUALISATION 21b** 








	WIRELINE DRA	WING								
							13	3 0 2		
							7 <sub>1 8</sub> <sup>13</sup>	14 12 11 $5$ 6 3		
							k i k i	4		
										2
-										
	T			1		1		- T	1	
	Date By January 2022 SB	ty Record Colle	Notes:     This visualisation is a planar projection panorama; View flat at a comfortable arm's length.	Viewpoint Information: Grid Reference:	181952E 638648N	Layout Information: Layout:	earraghail.wfl	Wireline Key:		44
	Image Size QA 820 x 260mm DT	TR Eilean Carrach	<ol> <li>This visualisation is a planar projection panorama; View flat at a comfortable arm's length.</li> <li>This data has been output directly from the wireline model; It ignores screening effects of woodland and other intervening objects.</li> <li>All directions given as bearings relative to Grid North (BNG).</li> <li>Location map scale: 1:50,000.</li> </ol>	Ground Height: Direction of Centre of View: <sup>3</sup>	6.5m AOD 017.60°	Hub Height: Height to Blade Tip:	102.5m 180m	Earraghail Renewable Energy Development Hub Light		
	Paper Size Rev 840 x 297mm -	PCH -		Vertical Field of View:	53.5° 18.2°	Nearest Visible Turbine: Number of Sets of Tips Visible: <sup>2</sup> Number of Hubs Visible: <sup>2</sup>	T14 @ 23208m 13 13	* Tower Light at half tower height		
$\vdash$	EGL-L-014G-LVIA-Visuals.indd	Carradale	Contains Ordnance Survey data © Crown copyright and database right 2021 © Crown copyright, All rights reserved. 2021 Licence number 100020565	Principal Distance:	812.5mm	Number of Hubs Visible: 2	13			





Earraghail Renewable Energy Development

Viewpoint 21: Carradale Harbour WIRELINE VISUALISATION 21d

### SCOTTISHPOWER RENEWABLES



# PHOTOMONTAGE

Date January 2022 Image Size 820 x 260mm QA DT Paper Size 840 x 297mm Rev EGL-L-014G-LVIA-Visuals.indd



### Notes:

This visualisation is a planar projection panorama; View flat at a comfortable arm's length.
 This data has been output directly from the wireline model; It ignores screening effects of woodland and other intervening objects.
 All directions given as bearings relative to Grid North (BNG).
 Location map scale: 1:50,000.

Contains Ordnance Survey data © Crown copyright and database right 2021 © Crown copyright, All rights reserved. 2021 Licence number 100020565

## Viewpoint Information:

- Grid Reference: Ground Height: Direction of Centre of View: <sup>3</sup> Horizontal Field of View: Vertical Field of View: Principal Distance:
- 181952E 638648N 6.5m AOD 017.60° 53.5° 18.2° 812.5mm



Photography Information: Camera: Lens: Camera Height: Photography Date: Photography Time:

Sony ILCE-7RM3 50mm Fixed Focal Length 1.5m 25/08/2019 16:13

#### Layout Information Layout:

Hub Height: Height to Blade Tip:

earraghail.wfl 102.5m 180m T14 @ 23208m Nearest Visible Turbine: Number of Sets of Tips Visible: <sup>2</sup> Number of Hubs Visible: 2 13





VIEW FLAT AT A COMFORTABLE ARM'S LENGTH G THIS IMAGE ON A SCREEN, ENLARGE TO FULL SCREEN HEIGHT

Earraghail Renewable Energy Development

Viewpoint 21: Carradale Harbour **PHOTOMONTAGE VISUALISATION 21e**